SW Maquoketa Land Use Plan

City of Maquoketa, IA The University of Iowa College of Engineering May 5th, 2022









Project Team

Nick Radcliffe, Thomas Dau, Matthew Huinker, & Shane Hochstetler



Presentation Outline






Design Elements

Increased Tax Base and Infrastructure Value



ESTIMATED TAX BASE INCREASE					
SINGLE-FAMILY TAX BASE INCREASE	\$	122,500,000.00			
MULTIFAMILY TAX BASE INCREASE	\$	6,976,000.00			
COMMERCIAL TAX BASE INCREASE	\$	4,817,000.00			
TOTAL TAX BASE INCREASE	\$	134,293,000.00			



Project Objectives and Goals



Proposed Zoning

ZONING AREA		
SINGLE-FAMILY RESIDENTIAL	128	ACRES
MULTIFAMILY RESIDENTIAL	8	ACRES
COMMERCIAL SPACE	15	ACRES
GREEN AND OPEN SPACE	133	ACRES

Public Open SpaceCommercial DevelopmentSingle-Family ResidentialMulti-Family Residential



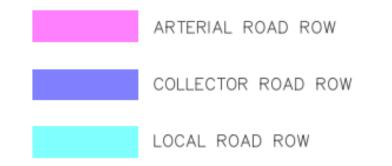


Civil and Environmental Engineering



Street Network

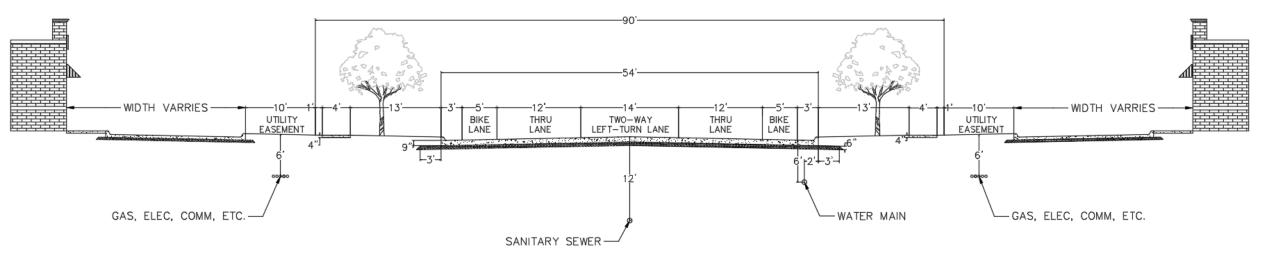
ROAD CLASSIFICATION	LENGTH (LF)	LENGTH (MILE)
ARTERIAL	6597	1.2
COLLECTOR	7667	1.5
LOCAL	20755	3.9
TOTAL	35019	6.6



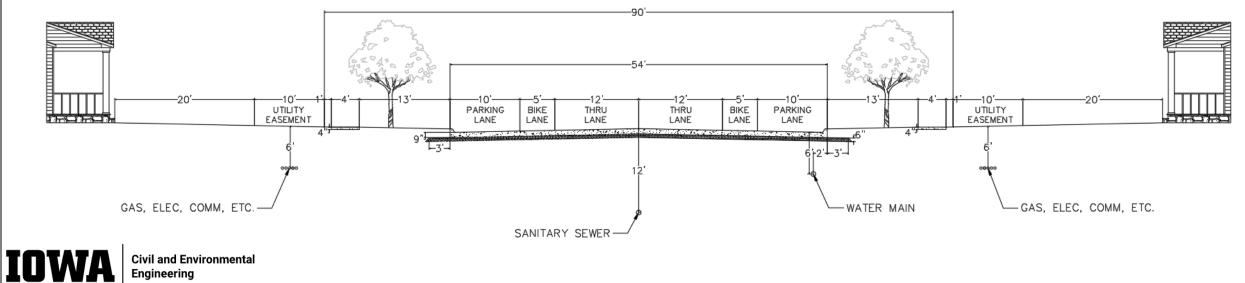




ARTERIAL STREET CROSS-SECTION COMMERCIAL AREA

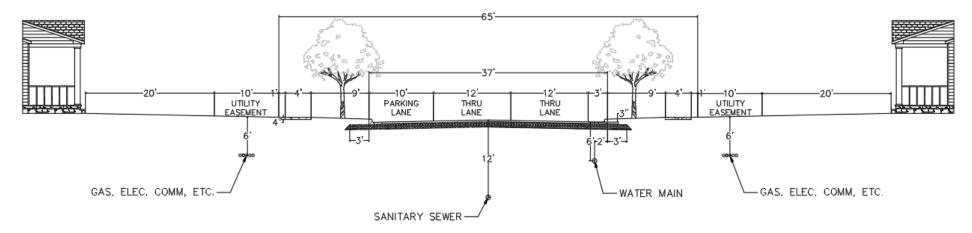


ARTERIAL STREET CROSS-SECTION RESIDENTIAL AREA

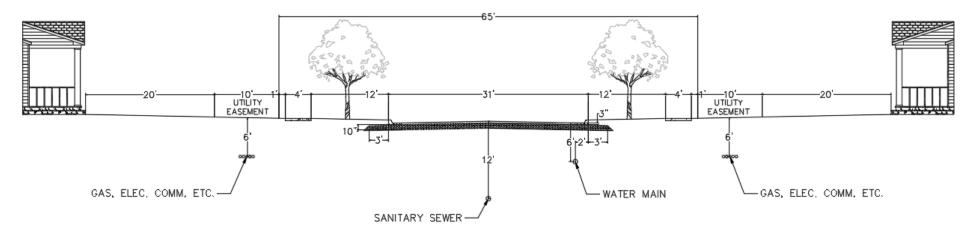


Engineering

COLLECTOR STREET CROSS-SECTION



LOCAL STREET CROSS-SECTION

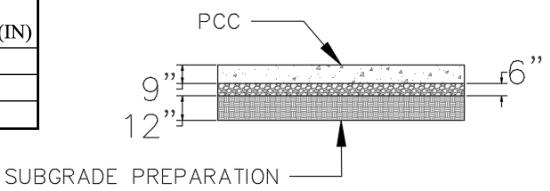




Pavement Design

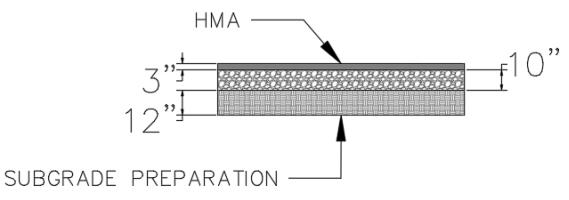
PAVMENT DESIGN							
ROAD	PAVEMENT	PAVEMENT	BASE				
CLASSIFICATION	TYPE	THICKNESS (IN)	THICKNESS (IN)				
ARTERIAL	PCC	9	6				
COLLECTOR	HMA	3	10				
LOCAL	HMA	3	10				


ARTERIAL PAVEMENT SECTION

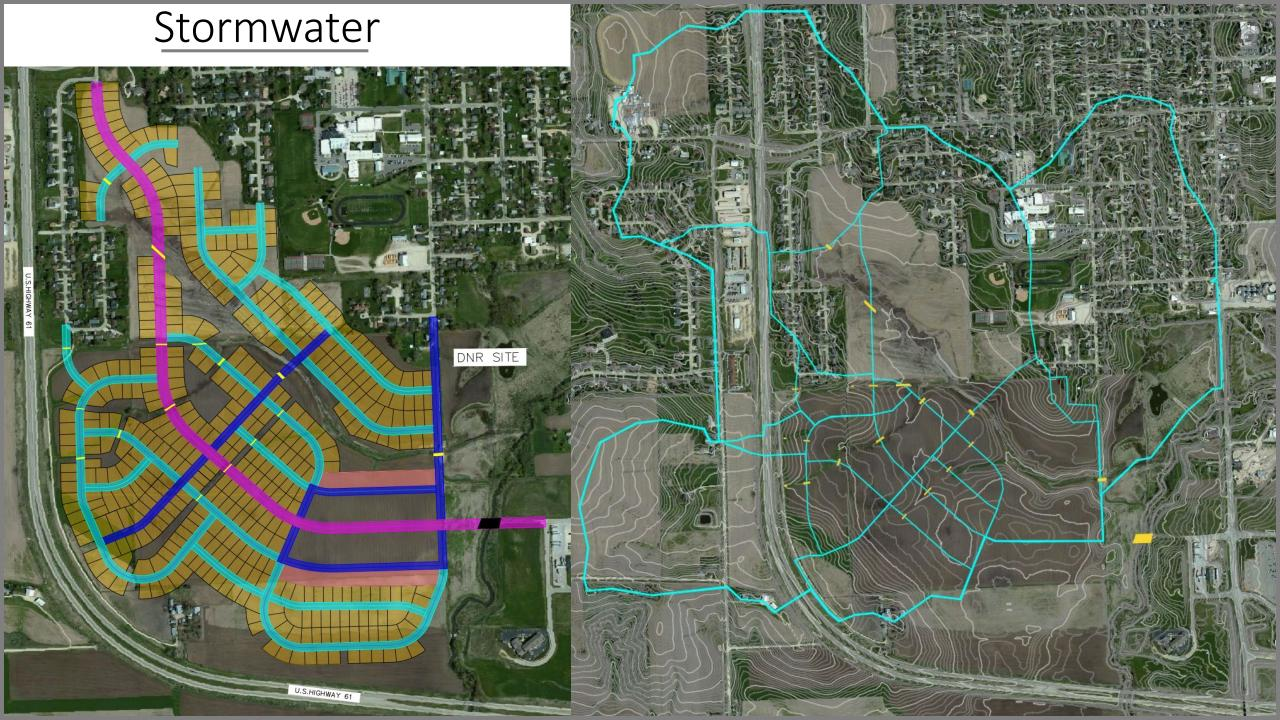




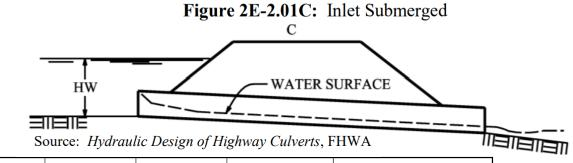
COLLECTOR AND LOCAL PAVEMENT SECTION







Culverts and Channels



CULVERT	DESCRIPTION	CULVERT LENGTH (FT)	CHANNEL TYPE	BOTTOM WIDTH (FT)	SIDE SLOPE (X H:1 V)	CHANNEL DEPTH (FT)	EMBANKMENT HEIGHT ABOVE CULVERT INVERT (FT)
1	DOUBLE 5' W x 8' H BOX	65	TRAPEZOIDAL	8	4	8.5	11.80
2	DOUBLE 5.5' W x 8' H BOX	145	TRAPEZOIDAL	8	4	9.0	12.20
3	DOUBLE 10' W x 10' H BOX	65	TRAPEZOIDAL	8	4	12.5	14.50
4	DOUBLE 10' W x 10' H BOX	85	TRAPEZOIDAL	8	4	13.0	15.50
5	60" DIAMETER	60	TRIANGULAR	0	3	5.0	7.10
6	66" DIAMETER	90	TRIANGULAR	0	3	5.0	7.20
7	30' DIAMETER	65	TRIANGULAR	0	3	2.0	4.70
8	DOUBLE 5' W x 6' H BOX	95	TRIANGULAR	0	3	6.5	9.50
9	DOUBLE 6' W x 6' H BOX	65	TRIANGULAR	0	3	6.0	8.60
10	DOUBLE 5' W x 5.5' H BOX	65	TRIANGULAR	0	3	6.0	8.00
11	DOUBLE 5' W x 6' H BOX	65	TRIANGULAR	0	3	5.0	8.50
12	54" DIAMETER	65	TRIANGULAR	0	3	4.0	6.60
13	60" DIAMETER	95	TRIANGULAR	0	3	5.0	7.30
14	5.5' W x 5' H BOX	70	TRIANGULAR	0	3	5.0	7.30
15	6' W x 5' H BOX	65	TRIANGULAR	0	3	5.0	7.60
16	DOUBLE 5' W x 5.5' H BOX	20	TRIANGULAR	0	3	6.0	8.00
17	30" DIAMETER	20	TRIANGULAR	0	3	2.0	4.70
18	66" DIAMETER	20	TRIANGULAR	0	3	5.0	7.20
19	54" DIAMETER	140	TRIANGULAR	0	3	5.0	7.40

Stormwater Detention

Mar mar Stat

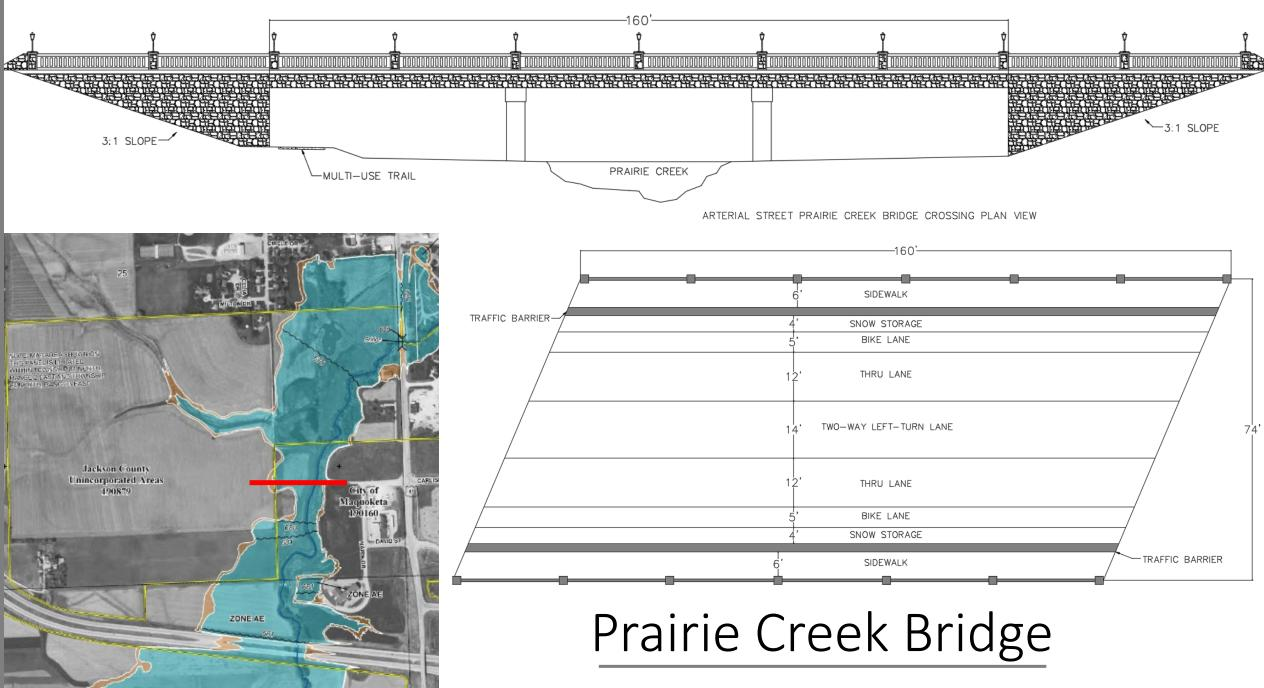
E	xistin	g prop	er	ty only			
Description	CN			Area		Area	
				(sf)		(ac)	
Impervious		9	98	107	282		2.46
Straight row crop			81	114443	103	26	52.72
Open Space			74	2863	177	6	65.73
Total		79).7	14414	562	33	30.91
Pe =		4	.9	in			
Propo	osed	prope	rty	only			
Description	CN		Ar	ea	Are	a	
			(sf	F)	(ac)	
Impervious		98	2	620095		60.15	
Residential 0.3 ac		82	5	517215		126.66	
Open Space		74	5	054169		116.03	
Commercial		94		906095		20.80	
Residential 1/8 ac		90		316988		7.28	
							-Ref
Total		83.0	14	414562		330.91	
Pe =		5.24	in				
Storage		9.38	ac	-ft			Braylow?



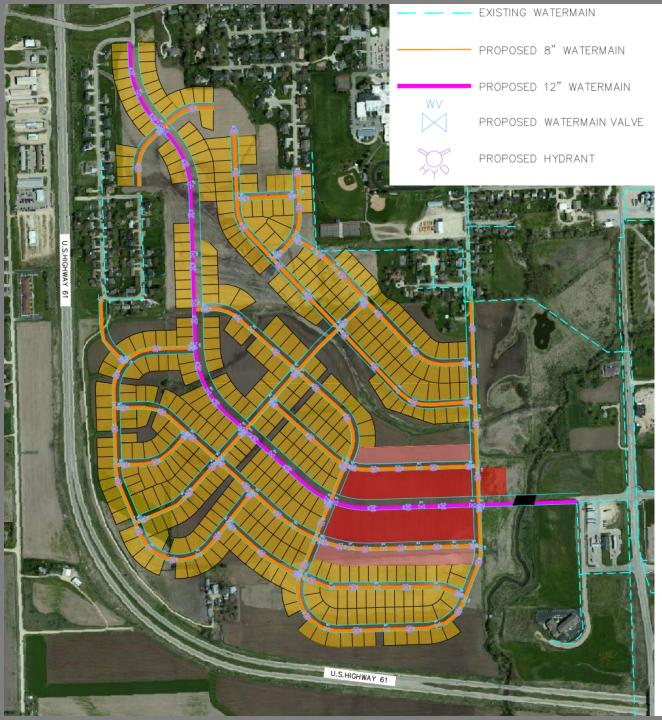
U.S.HIGHWAY 61



ARTERIAL STREET PRAIRIE CREEK BRIDGE CROSSING







Water Main

Distance Between Buildings	Needed Fire Flow
Over 100'	500 gpm
31' to 100'	750 gpm
11' to 30'	1,000 gpm
10' or less	1,500 gpm



WATER MAIN QUANTITIES	
NUMBER OF HYDRANTS	101
NUMBER OF VALVES	199
LENGTH OF 12" PIPE (LF)	6597
LENGTH OF 8" PIPE (LF)	28422



Sanitary Sewer



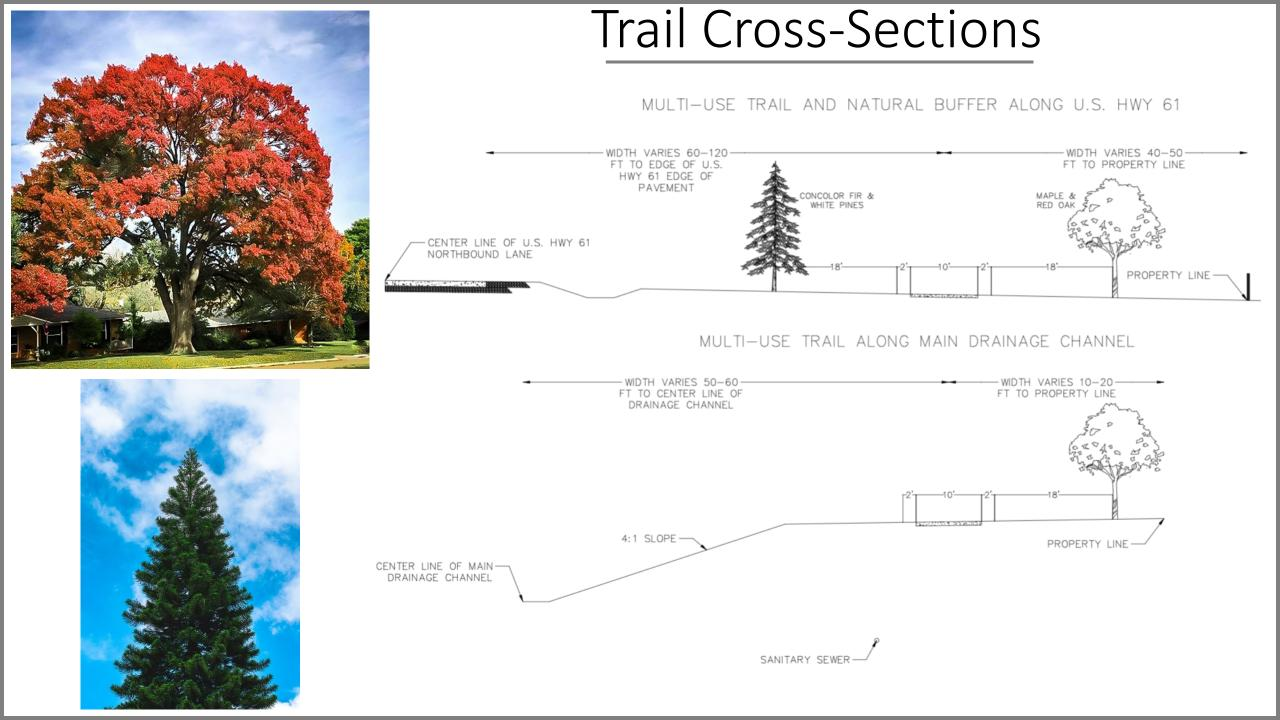
SANITARY SEWER QUANTITIES				
LENGTH OF 8" PIPE (LF)	29813			
LENGTH OF 12" PIPE (LF)	3202			
NUMBER OF MANHOLES	140			



Public Open Space and Trail Network



PCC TRAIL QUANTITIES		
AREA OF 5" PCC (SF)	136890	
AREA OF 7" PCC (SF)	31878	
LENGTH OF MAIN LOOP (MILES)	2.35	



Increased Tax Base for the City of Maquoketa, IA

ESTIMATED TAX BASE INCREASE				
SINGLE-FAMILY TAX BASE INCREASE	\$	122,500,000.00		
MULTIFAMILY TAX BASE INCREASE	\$	6,976,000.00		
COMMERCIAL TAX BASE INCREASE	\$	4,817,000.00		
TOTAL TAX BASE INCREASE	\$	134,293,000.00		

CITY OF MAQUOKETA ONE OF A KIND





Increased Infrastructure Value and Total Development Cost



TOTAL INFRASTRUCTURE VALUE FOLLOW DEVELOPMENT	VINO	G FULL
STORM WATER	\$	5,414,558.76
WATER MAIN	\$	2,625,300.55
SANITARY SEWER	\$	2,313,266.76
ROAD NETWORK	\$	8,980,447.26
PRAIRIE CREEK BRIDGE	\$	1,149,068.00
TRAIL NETWORK	\$	469,839.88
TOTAL VALUE OF INFRASTRUCTURE	\$	20,952,500.00

CITY OF MAQUOKETA ONE OF A KIND

TOTAL DEVELOPMENT COST	
CONSTRUCTION SUBTOTAL	\$ 20,952,481.21
25% EARTH WORK & CONTINGENCIES	\$ 5,238,120.30
8% ENGINEERING & ADMINISTRATION	\$ 1,676,198.50
TOTAL DEVELOPMENT COST	\$ 27,867,000.00



SW Maquoketa Land Use Plan

City of Maquoketa, IA DRHH Engineering The University of Iowa College of Engineering May 5th, 2022





