## Keokuk: Pathways and Greenways Plan





Nate Bauer, Nelson Loring, Hannah Neel, Nadia Silva, Joseph Wilensky

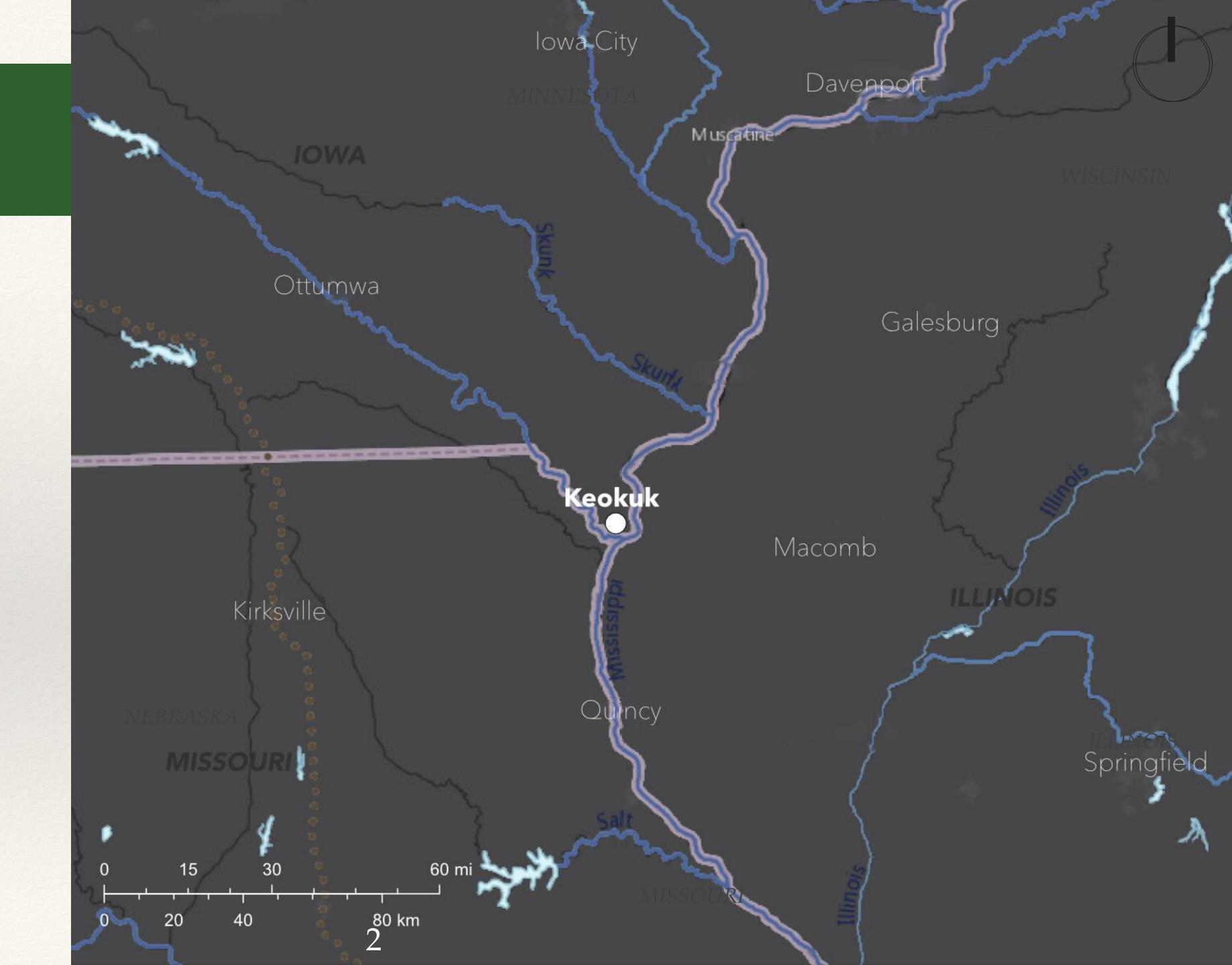
May 2020

University of Iowa School of Urban & Regional Planning



### Outline

- Existing Conditions
- Proposed Network Plan
- Greenway Matrix
- Policies
- Next Steps

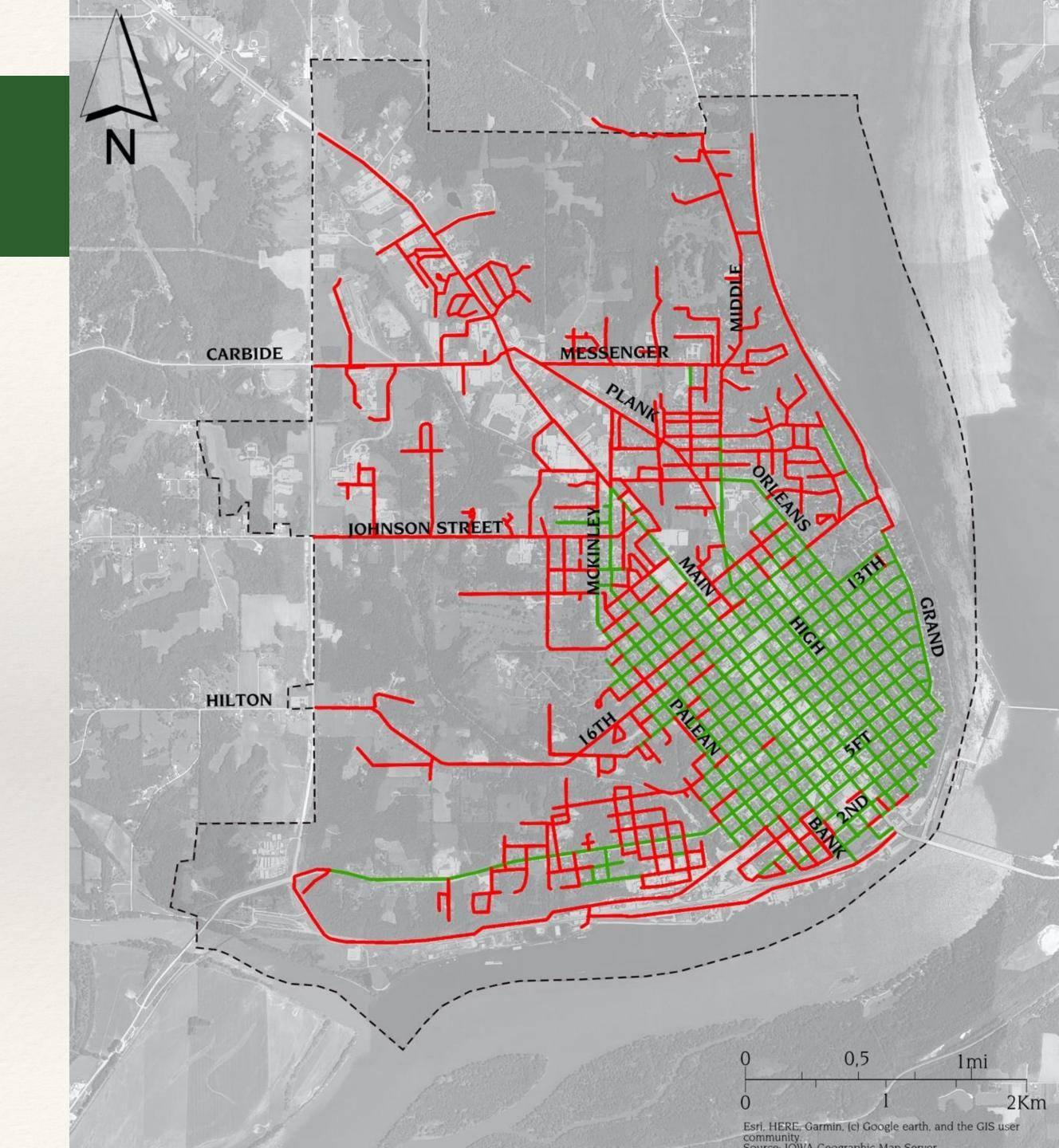


## 1. Project Goal

Our project will provide Keokuk with a proposed pathway network and a system to prioritize low-cost investments in natural stormwater mitigation measures to increase community mobility and quality of life.

### 1. Existing Conditions

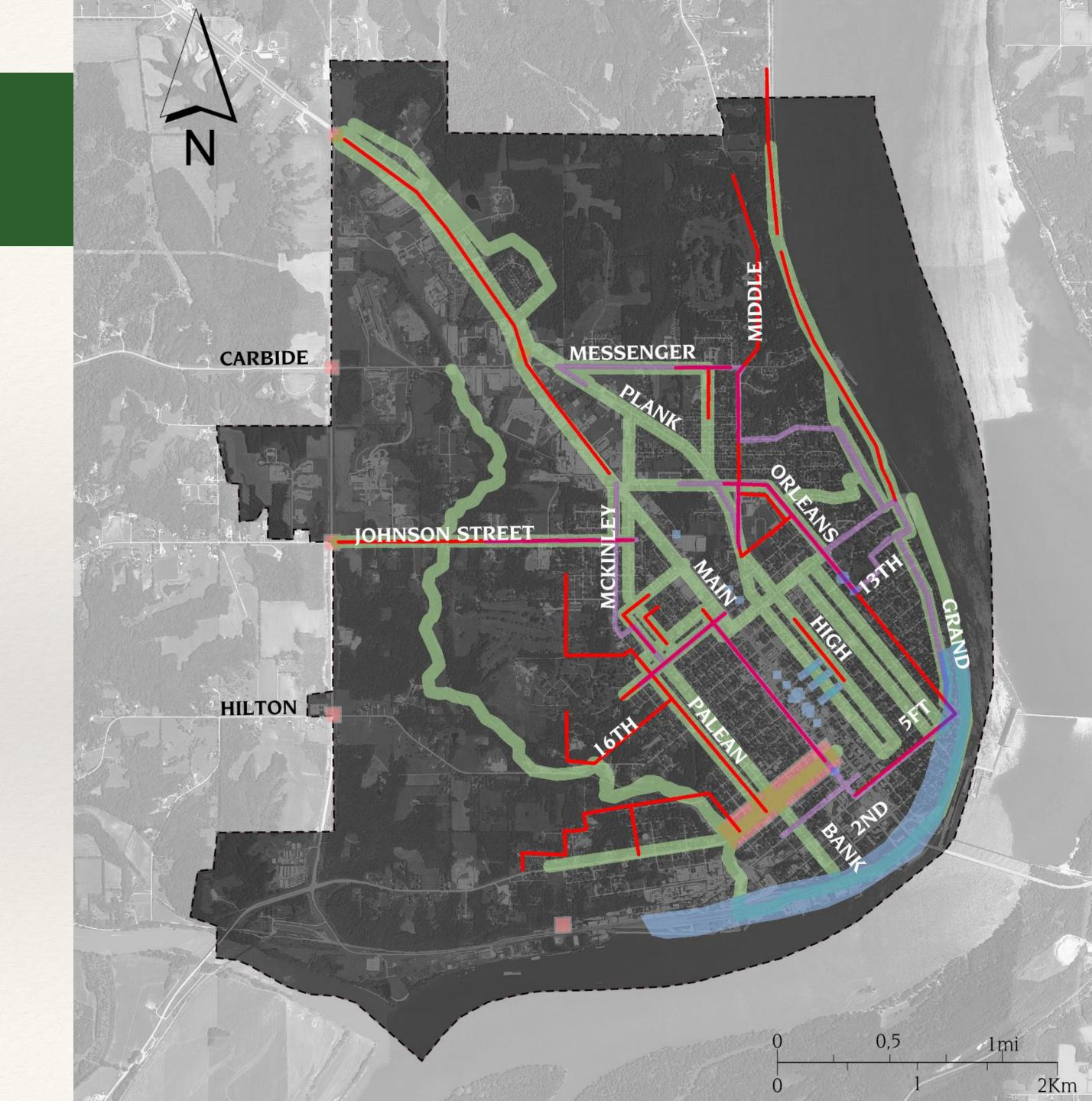
- Sidewalk Inventory
- AADT
- Crash Volume
- Street Conditions
- Points of Interest
- Sewer Separation Project



### 1. Existing Conditions

#### Experts & Community Inputs

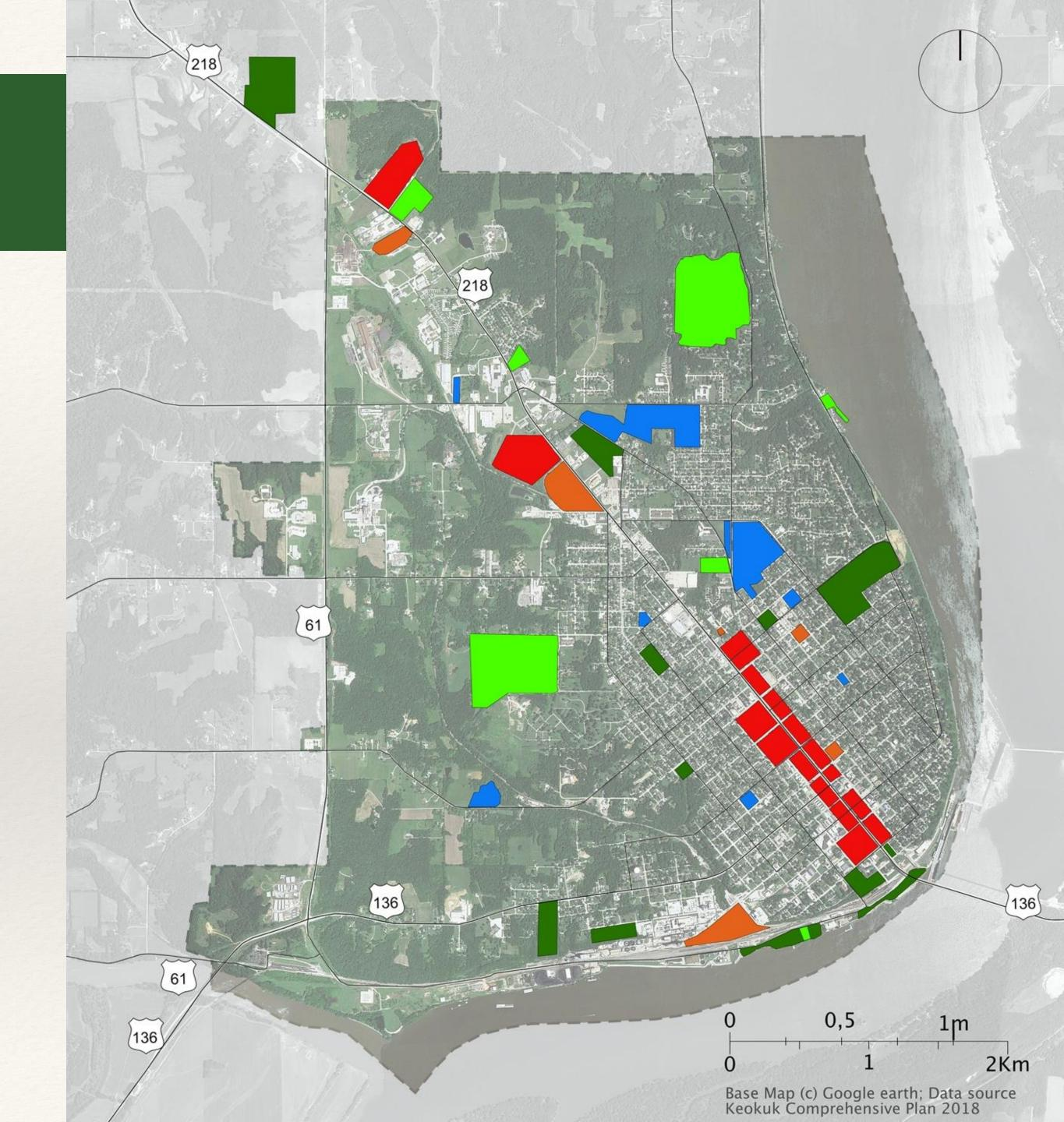
- Dangerous areas
- Pathway suggestions
- Currently used routes
- Flooding locations



## 2. Proposed Network

#### Points of Interest

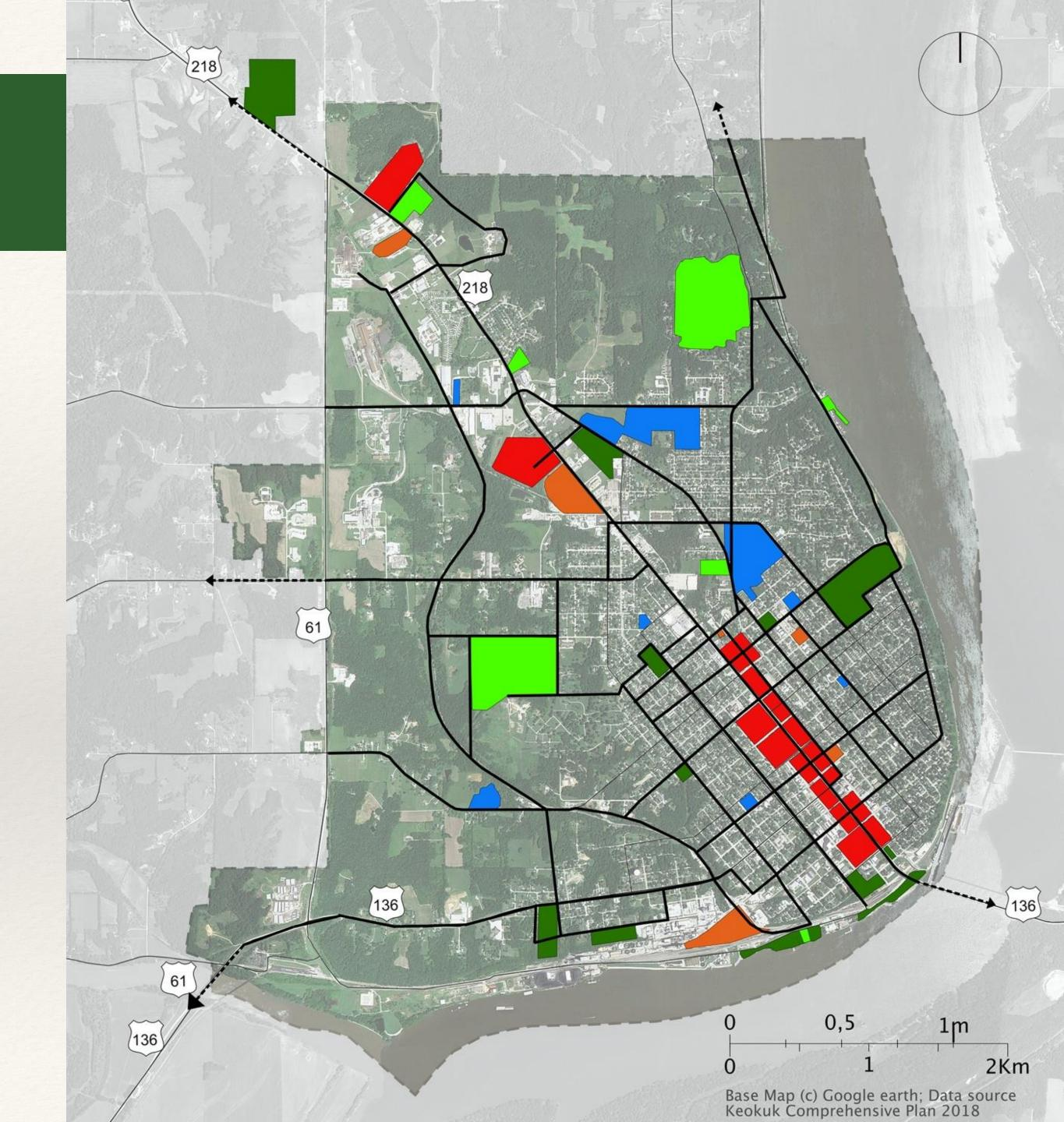
- Schools
- Major employers
- Public Parks
- Private Parks
- Commercial



## 2. Proposed Network

#### Points of Interest

- Schools
- Major employers
- Public Parks
  - Private Parks
  - Commercial



## 3. Network Plan State Guidelines

#### **Treatments**

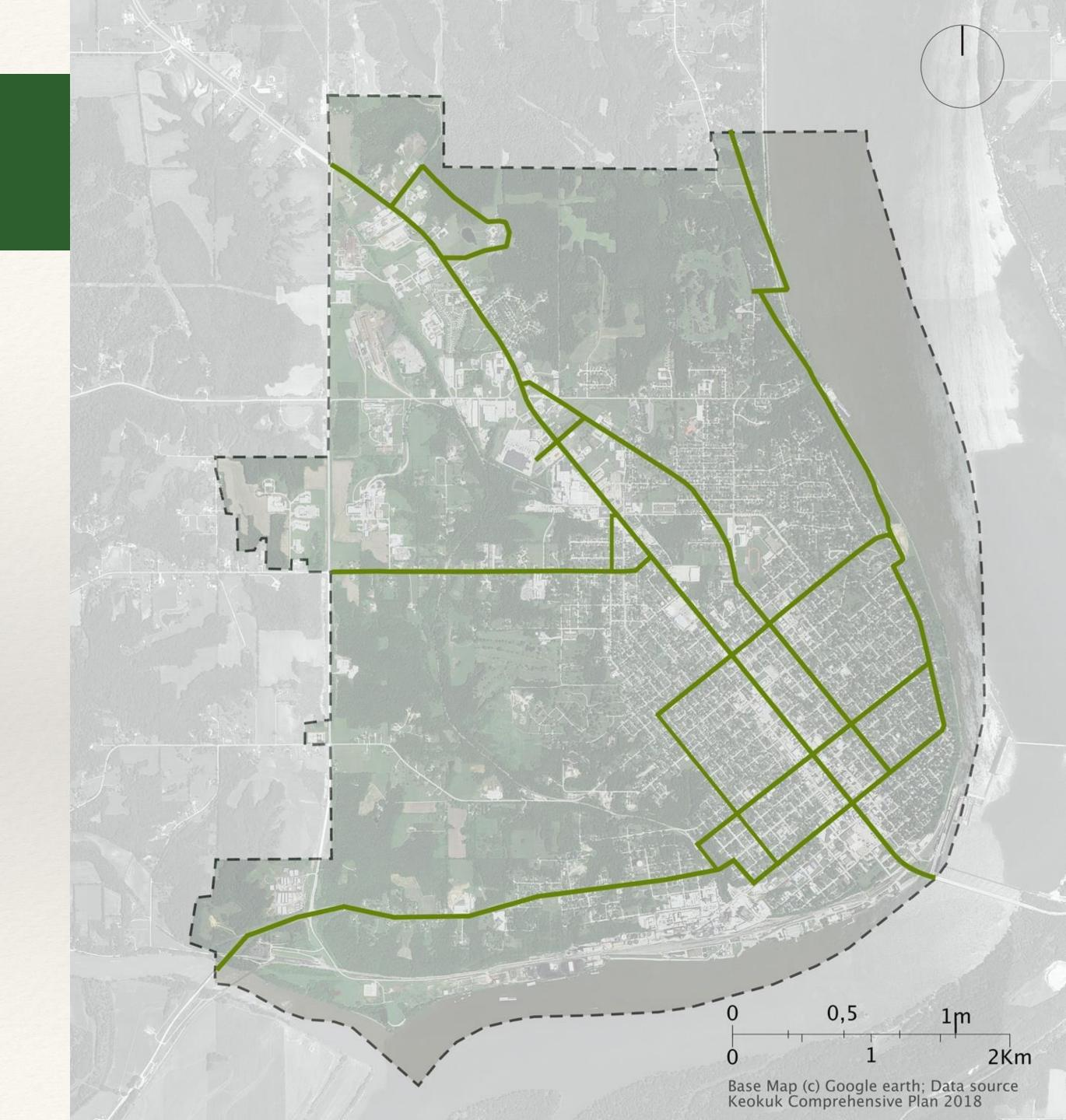
- Legend:
- **Shared Lanes**
- **Conventional Lanes**
- Multi-Use Trails
- Bike Boulevards
  - **Buffered Lanes**

Continuous lines (proposal)

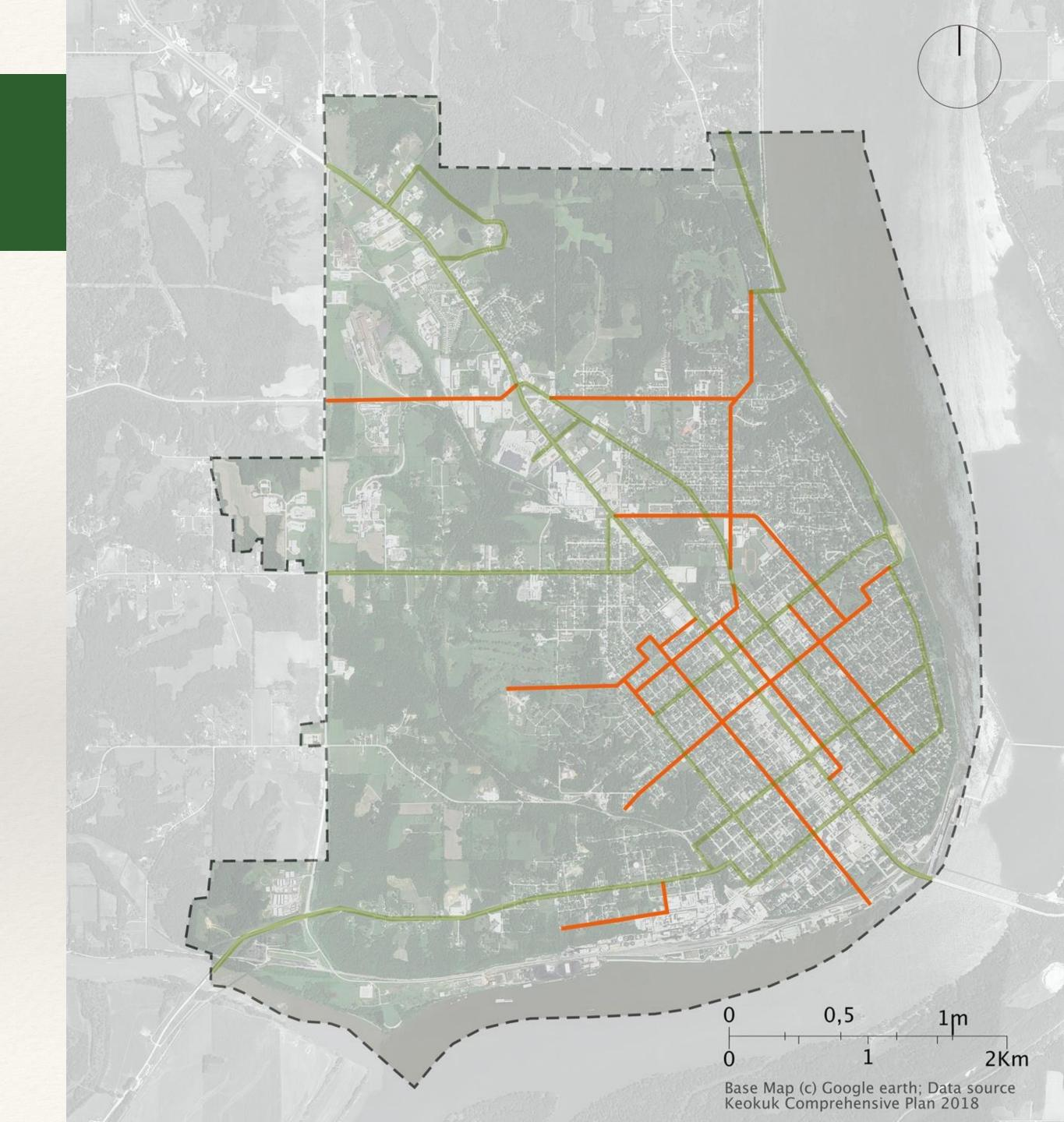
**Dashed lines (optional)** 



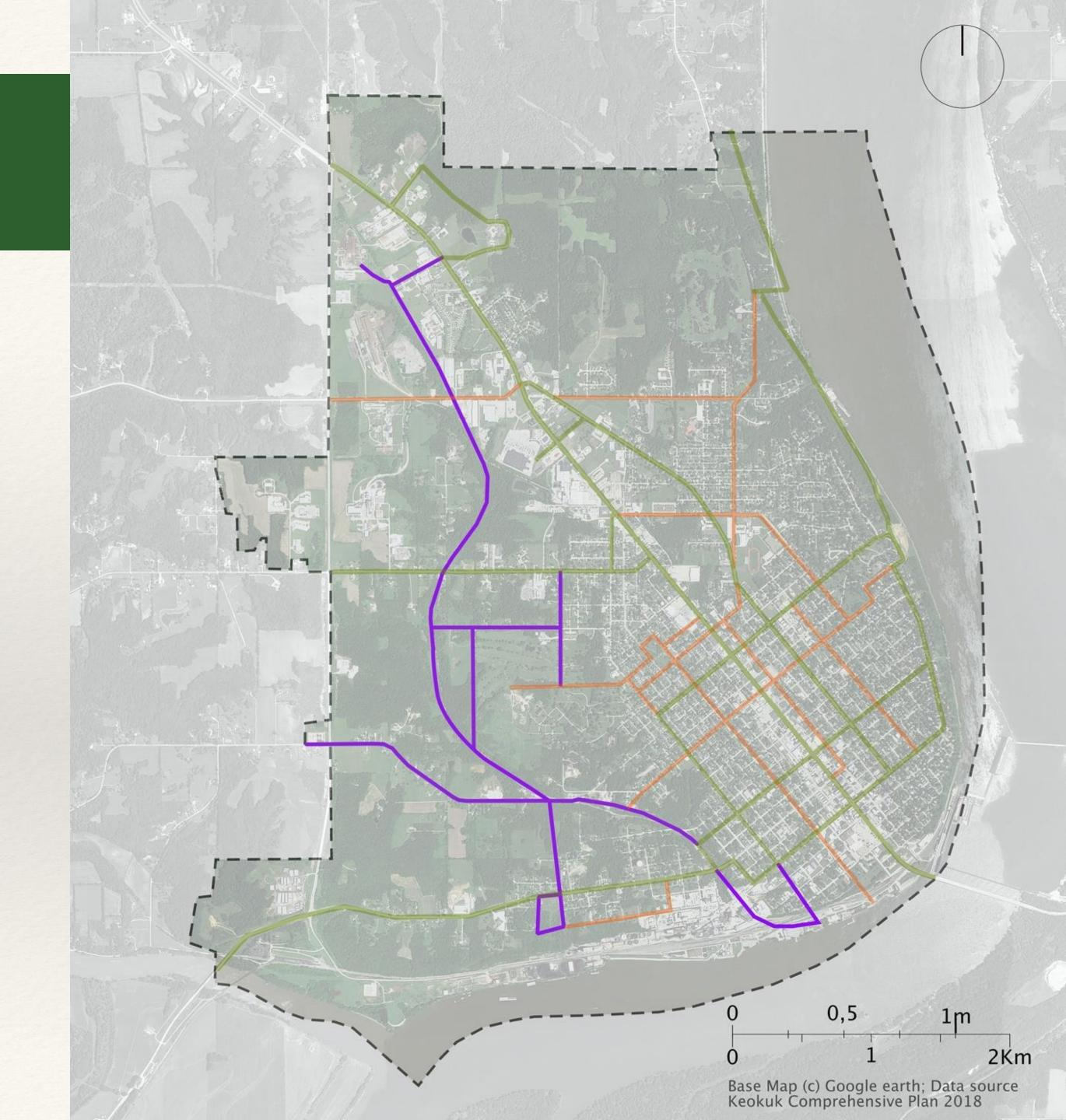
- Phase 1
  - Priority Connections



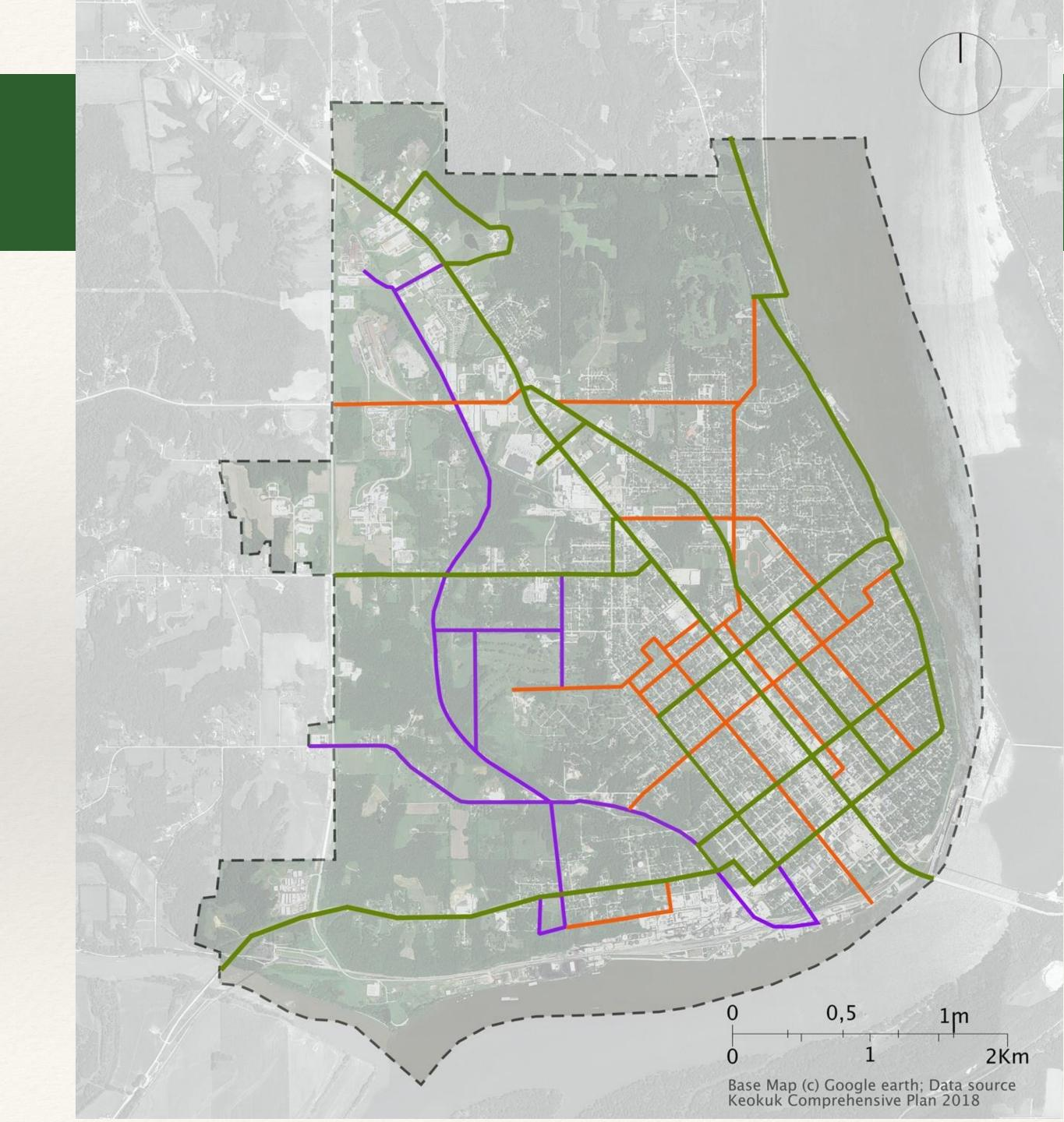
- Phase 2
  - Filling out the network



- Phase 3
  - Aspirational connections



- Legend:
  - Phase 1
- Phase 2
- Phase 3



## Greenways




- Beautify areas and control stormwater runoff
- Additional recreational opportunities and reduce infrastructure costs
- Implement alongside Sewer Remediation Phases




## 4. Greenway – Examples

Greenway treatment examples









## 4. Greenway - Placement Considerations

- Traffic volumes
- Proximity to Pathway Network/Green Street treatments
- Block characteristics, land uses, and parcel ownership
- Parcel access points
- Street conditions
- Flooding characteristics
- Sewer separation locations

### 5. Policies

- Promote Sidewalk construction and rehabilitation
- Promote street design and reconstruction with pedestrian/bicycling facilities in mind
- Require/encourage pedestrian/bicycling facilities for new development or near points of interest
- Etc.

## 6. Community Interactions

- Upcoming Community Events
  - Pop-Up Event
  - Remote Engagement











## 7. Renderings

- South Side
- North 6th Street
- Blondeau Street
- Main Street



















